


Fire Statistics

- Fires and Acres 2022 YTD
- •6319 fires for 335,682 acres
 - LNU 437 fires for 2631 acres

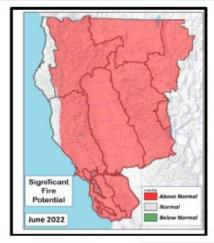
- Fires and Acres 2021 YTD
- •6,768 fires for 2,489,405 acres
 - LNU 446 fires for 834 acres



MONTHLY/SEASONAL OUTLOOKS

ISSUED JUNE 1, 2022 VALID JUNE - SEPTEMBER 2022










*Significant Fire Potential per Predictive Service Area (PSA)

June - September 2022 North Ops Highlights

 Weather outlook for June to September calls for mixed temperature anomalies with near to slightly below normal June and July then near to slightly above normal during August and September with near to below normal precipitation.

MONTHLY/SEASONAL OUTLOOKS







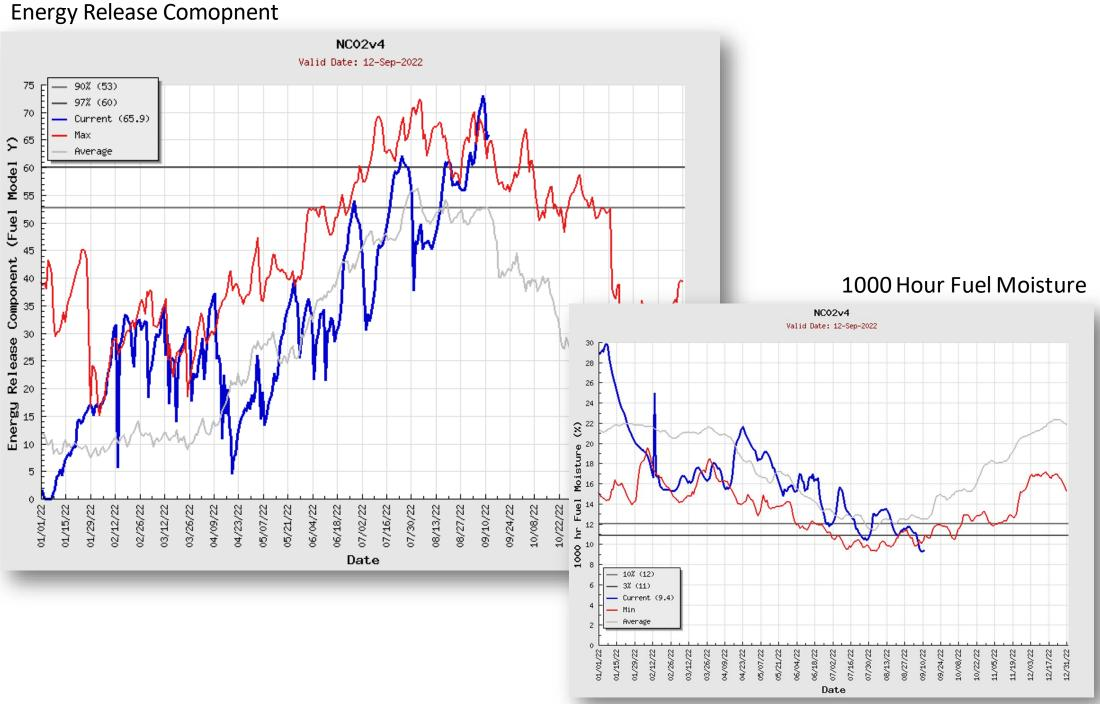




*Significant Fire Potential per Predictive Service Area (PSA)

September - December 2022 North Ops Highlights

- Weather outlook for Sep to Dec calls for mixed temp & precip. anomalies but generally near to above normal temps and near to below normal precip.
- Flammable alignments between live and dead fuels should occur over extended periods from Sep through Oct with fuel conditions improving during Nov/Dec.
- Significant Fire Potential is Above Normal all elevations & areas during Sep except for portions of the near Coastal regions.
- Significant Fire Potential is Above Normal from west of the lower Cascade-Sierra Crest to the Pacific during Oct then reduces to Normal all areas in Nov and Dec.



McClellan Air Attack Base T-132 T-103





Fresno Air Attack Base T-01



10 Exclusive Use Copters

Napa County Airport



SAAB



Hemet, Paso, Porterville, Chico, Sanger, Columbia, Auburn, Siskiyou

